


May 14, 2024 Public Hearing

The current proposal is: <u>Preservation Department – Item 3, LPC-23-10177</u>

431 7th Avenue – Park Slope Historic District Extension Borough of Brooklyn

To testify virtually, please join Zoom

Webinar ID: 825 9802 2468 Passcode: 721460 By Phone: 1 646-558-8656 US (New York) 877-853-5257 (Toll free) US 888 475 4499 (Toll free) **Note**: If you want to testify virtually on an item, join the Zoom webinar at the agenda's "Be Here by" time (about an hour in advance). When the Chair indicates it's time to testify, "raise your hand" via the Zoom app if you want to speak (*9 on the phone). Those who signed up in advance will be called first.



LANDMARKS PRESERVATION COMMISSION DESIGN PRESENTATION

MAY 14TH, 2024

431 7TH AVENUE BROOKLYN, NY

SHEET LIST

PROJECT BACKGROUND

- 2) SITE LOCATION
- 3) AERIAL VIEWS
- 4) TAX IMAGES
- 5) HISTORIC MAPS
- 6) EXISTING BLOCK PLAN
- 7) EXISTING AND PROPOSED AERIAL BLOCK PAN

BLOCK EXISTING CONDITIONS:

8) EXISTING SITE CONDITIONS
9) EXISTING SITE CONDITIONS
10) EXISTING SITE CONDITIONS
11) EXISTING SITE CONDITIONS
12) EXISTING SITE CONDITIONS

STREETSCAPE 13) EXISTING STREETSCAPE 14) PROPOSED STREETSCAPE

RENDERS

- 15) PROPOSED STREETSCAPE RENDER
- 16) PROPOSED RENDER
- 17) EXISTING STREETSCAPE FROM 7TH AVE
- 18) PROPOSED RENDER
- 19) PROPOSED BIRDSEYE VIEW RENDER

ELEVATIONS

- 20) PROPOSED ELEVATION
- 21) PROPOSED ELEVATION
- 22) PROPOSED ELEVATION
- 23) PROPOSED ELEVATION

SECTIONS:

- 24) PROPOSED SECTIONS
- 25) SIGHT LINE DIAGRAM
- 26) MAXIMUM VISIBILITY
- 27) MAXIMUM VISIBILITY

DETAILS

- 28) PROPOSED DETAILS
- 29) PROPOSED DETAILS
- 30) PROPOSED DETAILS
- 31) PROPOSED DETAILS
- 32) PROPOSED DETAILS

PLANS:

- 33) PROPOSED SITE PLAN
- 34) PROPOSED PLANS
- 35) PROPOSED PLANS
- 36) PROPOSED PLANS
- 37) CONCLUSION



431 7TH AVE, BROOKLYN, NY 05/14/2024 | PAGE 2






LANDMARKS PRESENTATION MAY 14TH, 2024

431 7TH AVENUE BROOKLYN, NY


ISSAC AND STERN ARCHITECTS

AERIAL VIEWS MAY 14TH, 2024


431 7TH AVENUE BROOKLYN, NY



AERIAL VIEW NORTH VIEW SITE



431 7TH AVE, BROOKLYN, NY 05/14/2024 | PAGE 3 431 7TH AVENUE BROOKLYN, NY




1940s TAX PHOTO (MUNICIPAL ARCHIVES) BLOCK: 1102 - LOT: 5



1940s TAX PHOTO (MUNICIPAL ARCHIVES) BLOCK: 1102 - LOT: 3





Enconern,

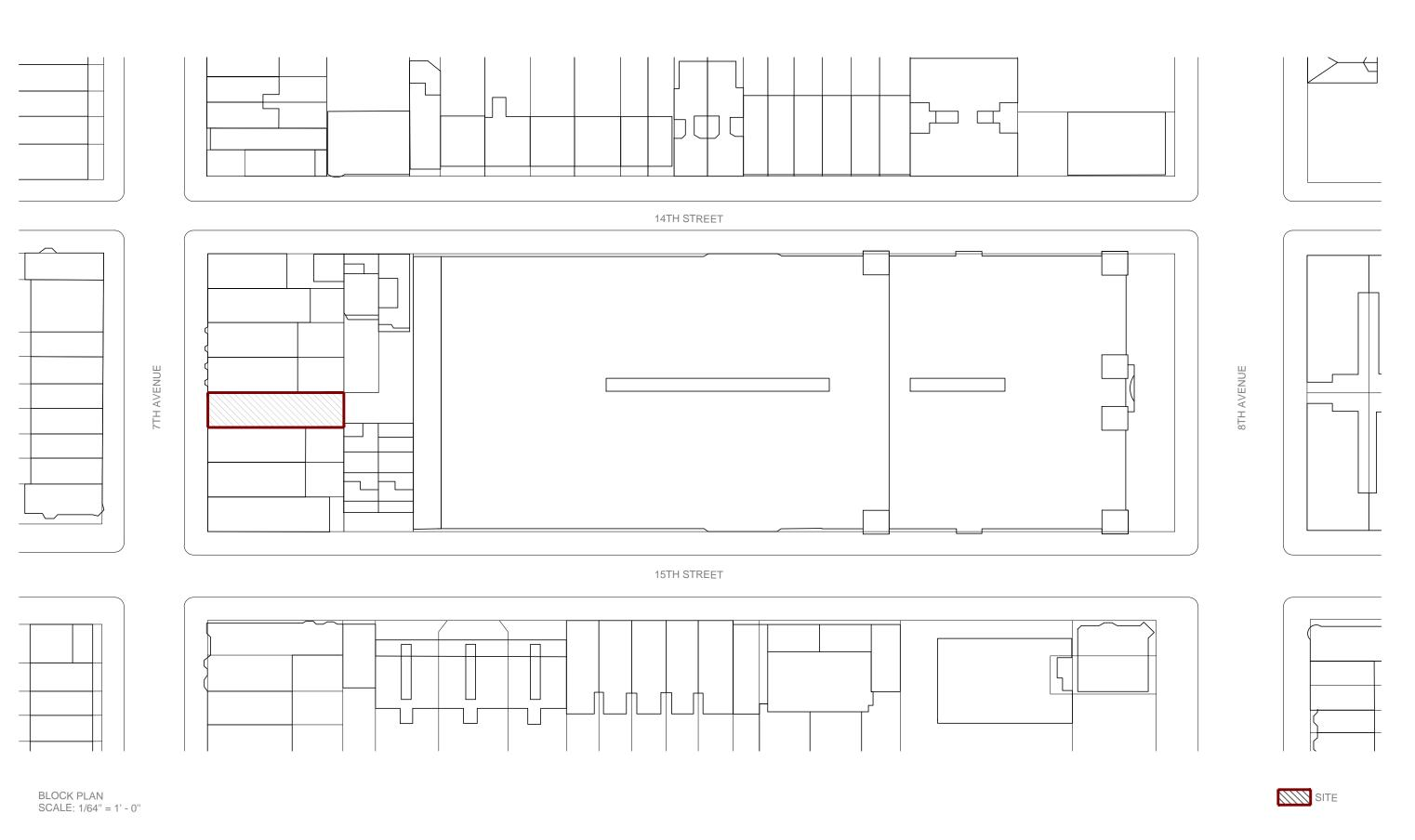
431 7TH AVENUE BROOKLYN, NY

HISTORIC MAPS MAY 14TH, 2024

431 7TH AVE, BROOKLYN, NY 05/14/2024 | PAGE 5

BLOCK MAPS MAY 14TH, 2024

431 7TH AVENUE BROOKLYN, NY



PROPOSED & EXISTING BLOCK PLAN MAY 14TH, 2024

431 7TH AVENUE BROOKLYN, NY



BLOCK PLAN SCALE: NTS


SITE



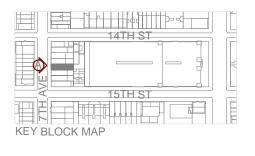
PROPOSED BLOCK PLAN SCALE: NTS

ISSAC AND STERN ARCHITECTS

431 7TH AVENUE BROOKLYN, NY




STREET VIEWS VIEW A



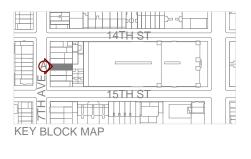
431 7TH AVENUE BROOKLYN, NY







SITE VIEW

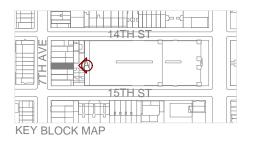


431 7TH AVENUE BROOKLYN, NY



STREET VIEW VIEW A

431 7TH AVE, BROOKLYN, NY 05/14/2024 I PAGE 10



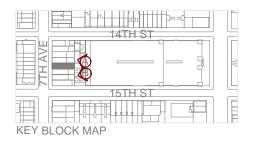
431 7TH AVENUE BROOKLYN, NY







SITE VIEW VIEW B



431 7TH AVENUE BROOKLYN, NY

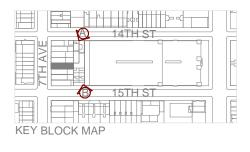


STREET VIEW VIEW A

SITE IS VISIBLE FROM 14TH STREET



SITE VIEW VIEW B



431 7TH AVENUE BROOKLYN, NY



EXISTING STREET ELEVATION @ 7TH AVE SCALE: 1/32"=1'-0"

EXISTING AND PROPOSED STREETSCAPE MAY 14TH, 2024

431 7TH AVENUE BROOKLYN, NY



EXISTING STREET ELEVATION @ 7TH AVE SCALE: 1/32"=1'-0"

PROPOSED STREETSCAPE RENDER MAY 14TH, 2024

431 7TH AVENUE BROOKLYN, NY

MATERIAL LEGEND



METAL PANELS, COLOR SELECTION

		1	2			1.5	
10 24	1		24	12			and a
	1		100		1.11	12 1	2.
	12.55	Area	and y		1923		22
1245	1		25			1	1200
		12	24	1		14	
		20-1-	1	and a	15 24	1	12 -
		1			12	100	13

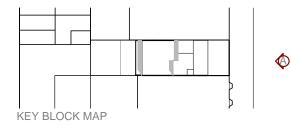
BRICK, COLOR TO MATCH ADJACENT BUILDING



F230 TERRACOTTA LOUVERS CUSTOM PANEL COLORS SAMPLE (LOPO)



FRONT ELEVATION




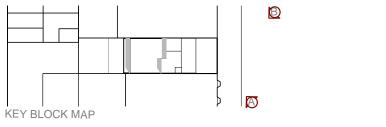


431 7TH AVENUE BROOKLYN, NY

PROPOSED RENDERS MAY 14TH, 2024

431 7TH AVE, BROOKLYN, NY 05/14/2024 | PAGE 16





431 7TH AVENUE BROOKLYN, NY



STREET VIEW FROM 7TH AVE BLOCK: 1100 VIEW A




MAXIMUM VISIBILITY STUDIES MAY 14TH, 2024


431 7TH AVENUE BROOKLYN, NY



VIEW A







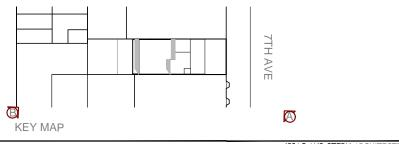
REAR ELEVATION BIRDSEYE VIEW VIEW B

FRONT ELEVATION BIRDSEYE VIEW VIEW A

PROPOSED BIRDSEYE RENDERS MAY 14TH, 2024

431 7TH AVENUE BROOKLYN, NY

431 7TH AVE, BROOKLYN, NY 05/14/2024 | PAGE 19



PROPOSED ELEVATIONS MAY 14TH, 2024

431 7TH AVENUE BROOKLYN, NY

MATERIAL LEGEND



METAL PANELS, COLOR SELECTION



BRICK, COLOR TO MATCH ADJACENT BUILDING



F230

TERRACOTTA CUSTOM PANEL COLORS SAMPLE (LOPO)


	نــ تەر	
ULKHEAD		
.O.C. EL.[+68'-11"] ල ත	₹stucco ¹	GRAVEL STOP
		CLEAR GLASS RAILING 3'-6" A.F.F
.O.C. EL.[+59'-11"] ද ද		CLEAR GLASS CLEAR GLASS CLEAR GLASS RAILING 3'-6" A.F.F
IXTH_FLOOR .O.C. EL.[+49'-11"]		METAL CORNICE
100"		TERRACOTTA PANEL BRICK
IFTH FLOOR .O.C. EL.[+39'-11"]		STONE SILL STONE
OURTH FLOOR OURTH FLOOR O.C. EL.[+29'-11"] HIRD FLOOR O.C. EL.[+19'-11"] O.C. EL.[+19'-11"]		TERRACOTTA PANEL
30'-0" BU BASE F 10'-0"		
HIRD_FLOOR		STONE SILL
0-0-10-10-10-10-10-10-10-10-10-10-10-10-		STONE HEADER
ECOND FLOOR		STORE SILL
ASE PLANE /		CLEAR GLASS
DATUM EL. :L.=[+0'-0"]	A A	METAL BASE BRICK
<u>IRST FLOOR</u> / :L.=[+0'-0"] 추		
ELLAR_FLOOR		

PROPOSED SOUTH ELEVATION SCALE: 3/32" = 1' - 0"

F	
	- TERRACOTTA PANEL
	⁻ BRICK - <u>STONE SILL</u>
	-STONE HEADER
	BRICK
	<u>TERRACOTTA</u> PANEL
	BRICK
	STONE SILL
	-STONE HEADER
	- STONE SILL - METAL
	-CLEAR GLASS
	-METAL BASE -BRICK

PROPOSED ELEVATIONS MAY 14TH, 2024

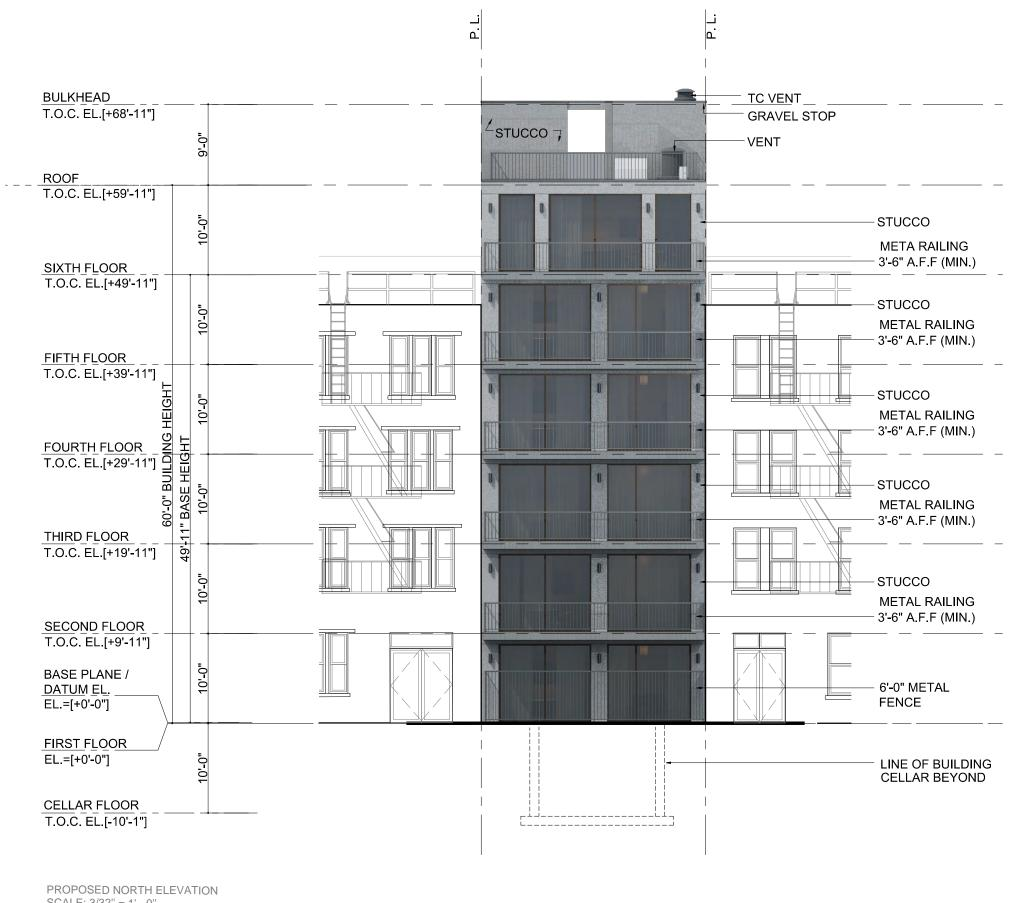
431 7TH AVENUE BROOKLYN, NY



REAR VIEW 429 7TH AVE

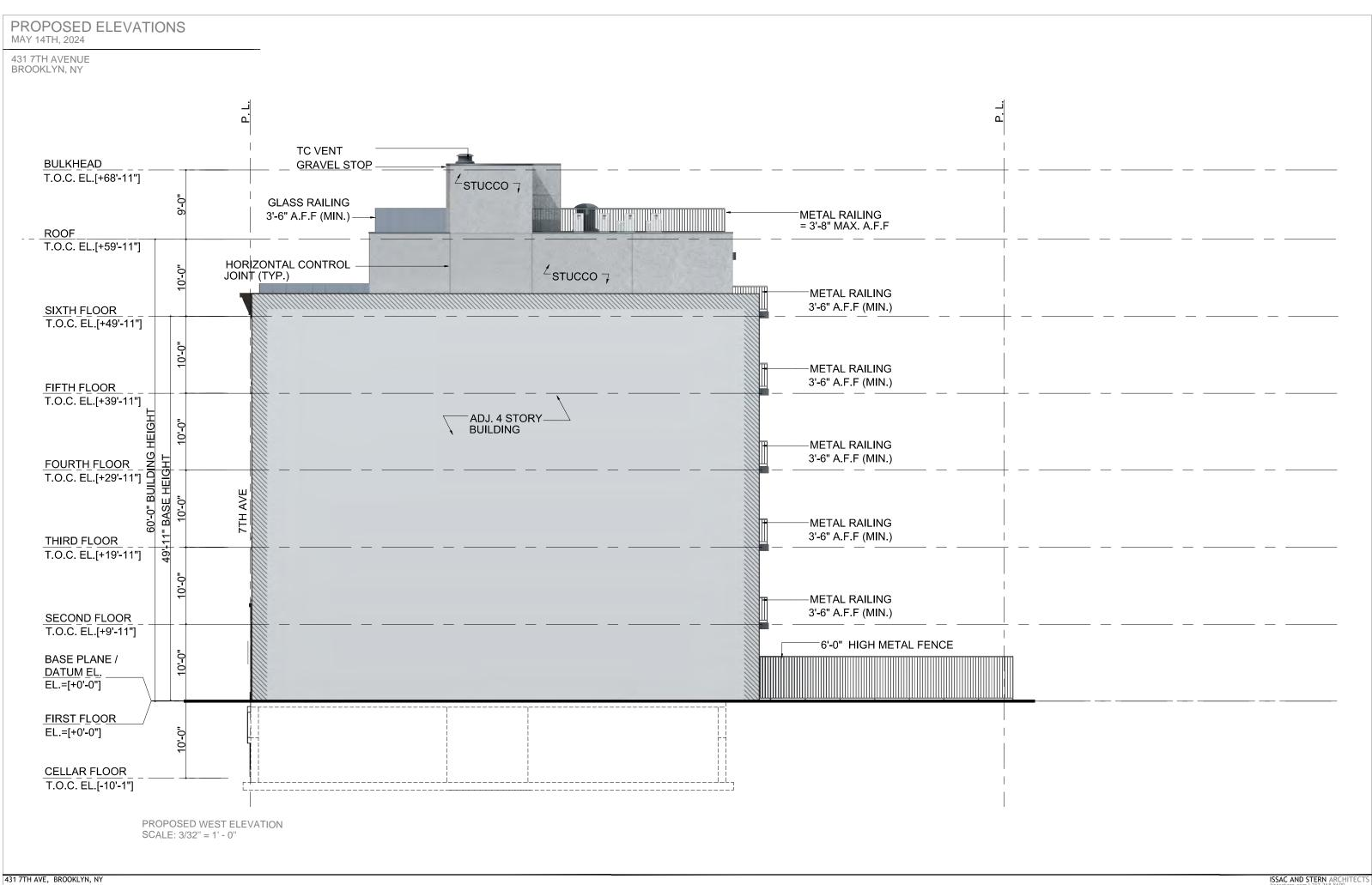


REAR VIEW 433 7TH AVE

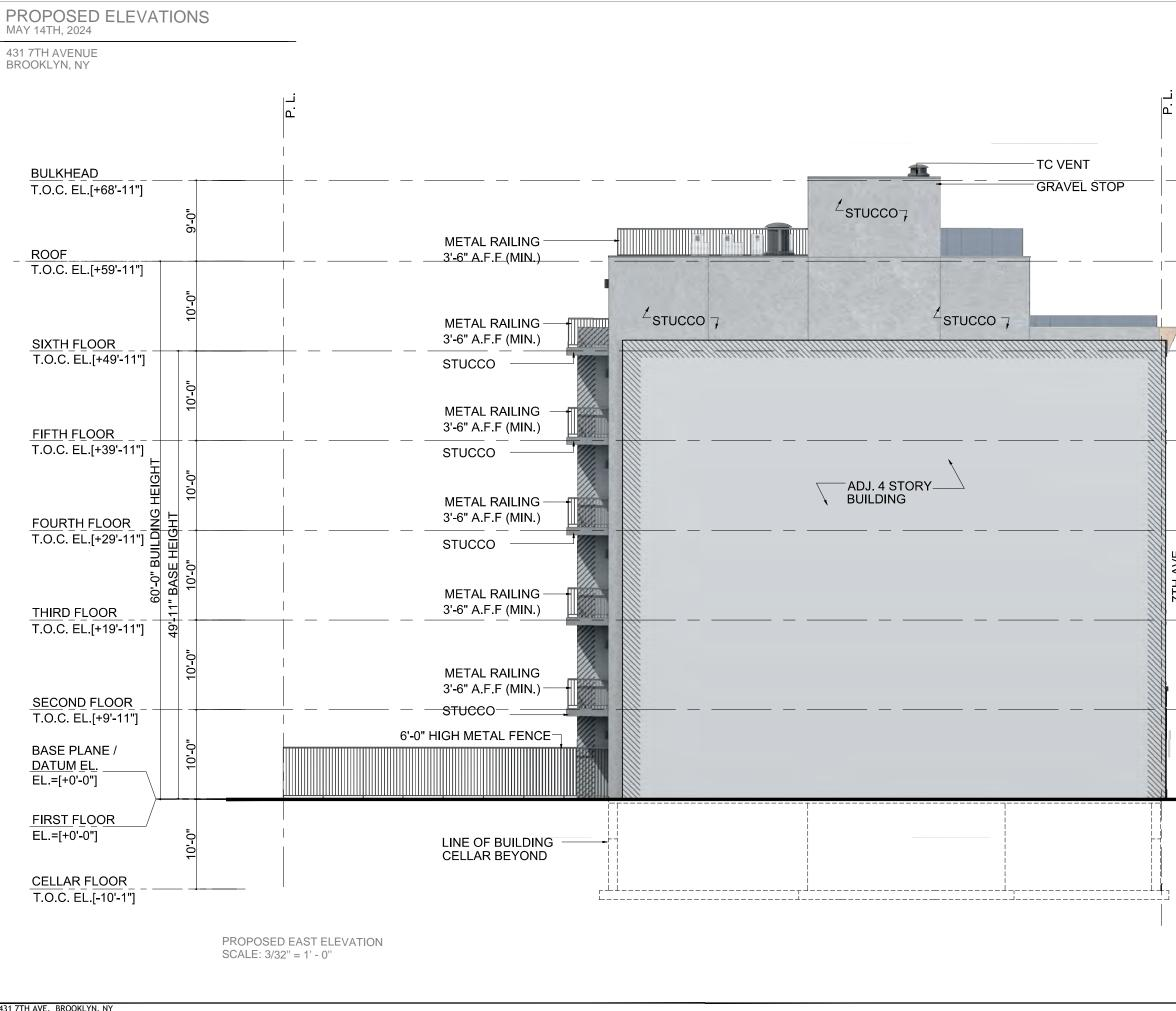


SCALE: 3/32" = 1' - 0"

ISSAC AND STERN ARCHITECTS

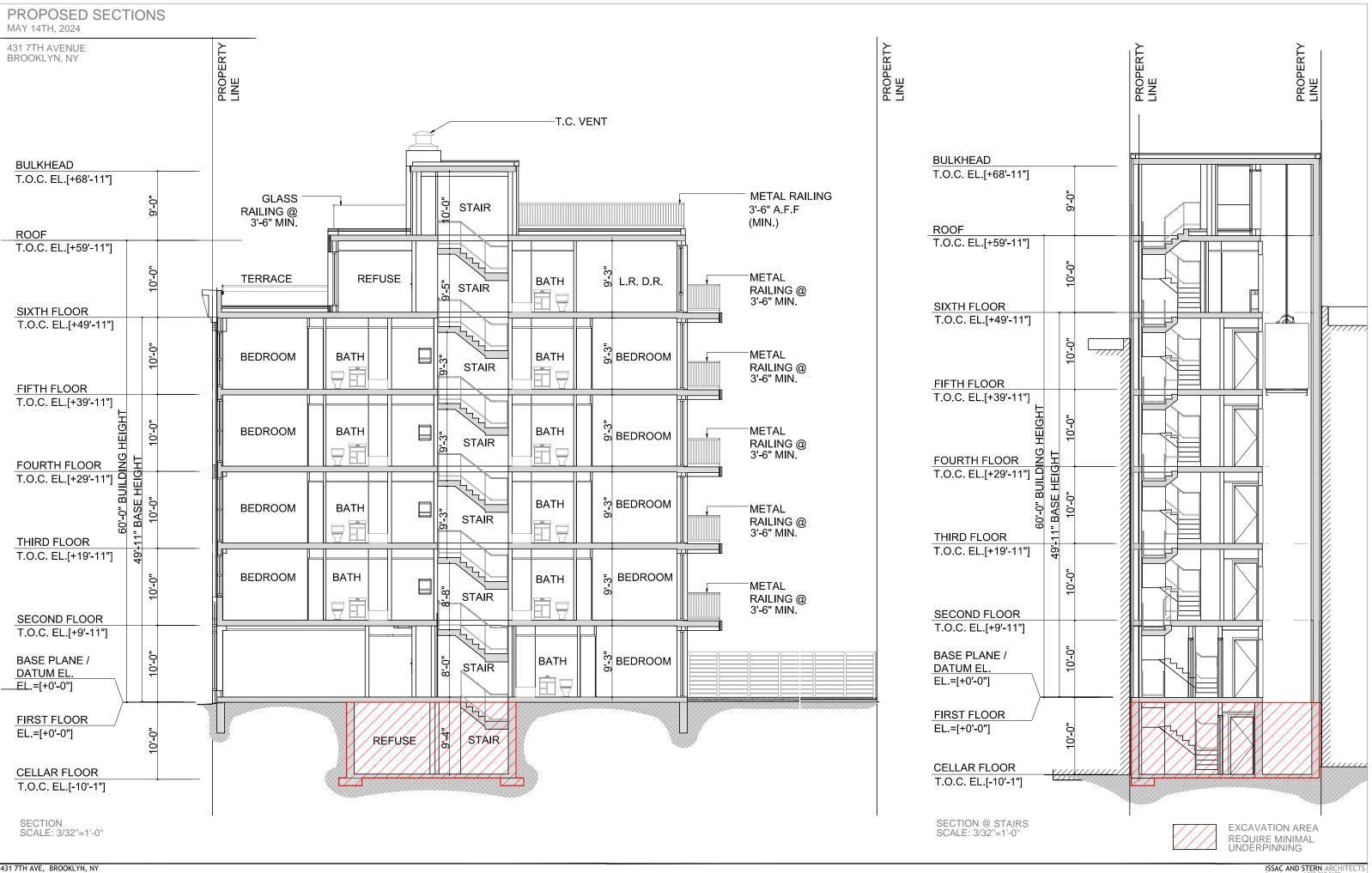


05/14/2024 | PAGE 22



431 7TH AVE, BROOKLYN, NY 05/14/2024 | PAGE 23

_	 	 	 		
_	 	 	 		
	 	 _	 		
_	 	 	 		
_	 	 			
_	 				
				ISSAC AND STER Issacstern.com I 212.	ARCHITECTS





431 7TH AVE, BROOKLYN, NY 05/14/2024 I PAGE 25

MAXIMUM	VISIBILITY
MAY 14TH, 2024	1

431 7TH AVENUE BROOKLYN, NY



VIEW FROM INTERSECTION AT 13TH STREET AND 7TH AVE

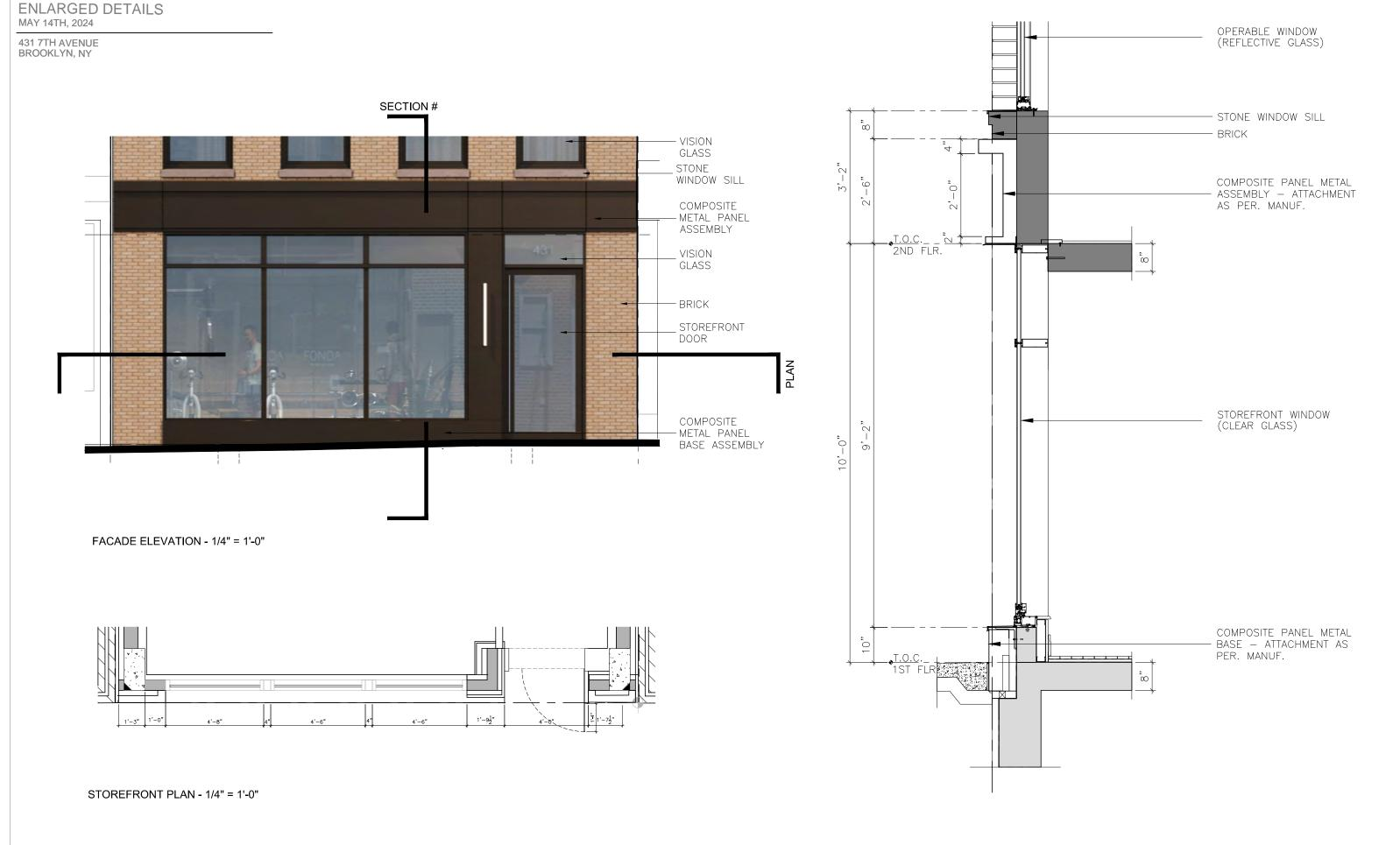


VIEW FROM INTERSECTION AT 12TH STREET AND 7TH AVE

431 7TH AVENUE BROOKLYN, NY



VIEW FROM INTERSECTION AT 11TH STREET AND 7TH AVE



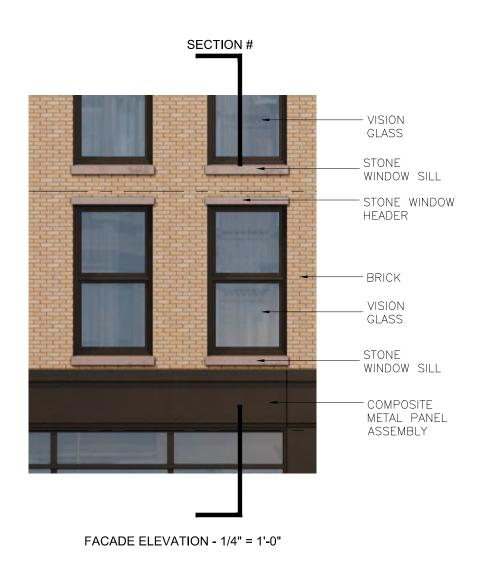
431 7TH AVE, BROOKLYN, NY 05/14/2024 | PAGE 28

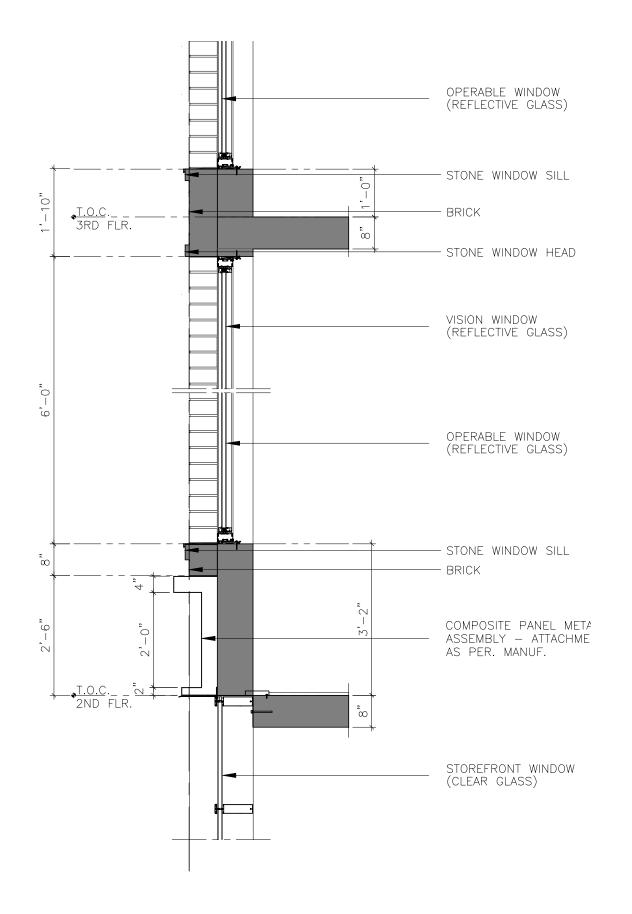
SECTION # - 1/2" = 1'-0"

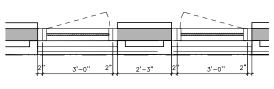
ISSAC AND STERN ARCHITECTS

ENLARGED DETAILS MAY 14TH, 2024

431 7TH AVENUE BROOKLYN, NY







PLAN - 1/4" = 1'-0"

SECTION # - 1/2" = 1'-0"

431 7TH AVE, BROOKLYN, NY 05/14/2024 | PAGE 29

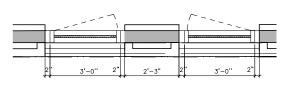
ISSAC AND STERN ARCHITECTS

ENLARGED DETAILS MAY 14TH, 2024

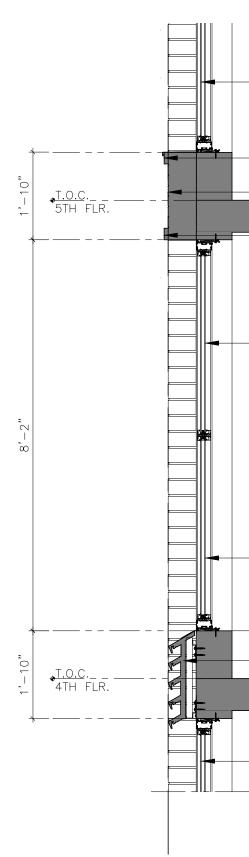
431 7TH AVENUE BROOKLYN, NY



FACADE ELEVATION - 1/4" = 1'-0"

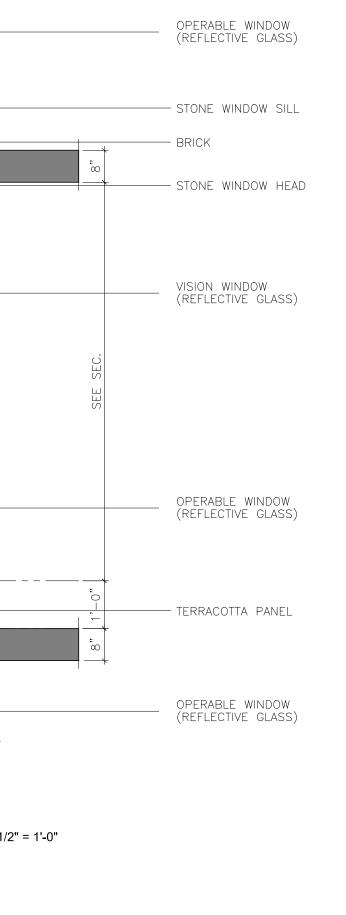


PLAN - 1/4" = 1'-0"



SECTION # - 1/2" = 1'-0"

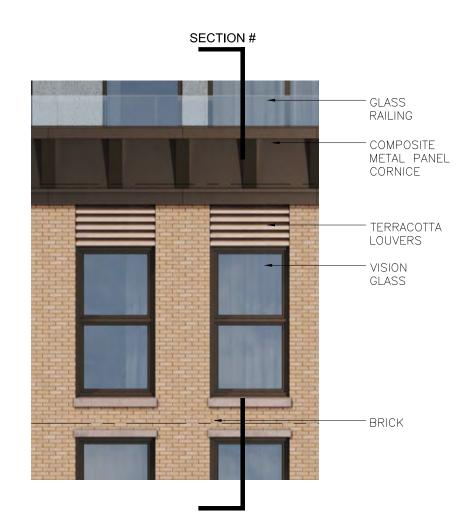
431 7TH AVE, BROOKLYN, NY 05/14/2024 I PAGE 30



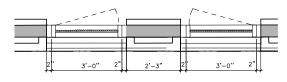
ISSAC AND STERN ARCHITECTS

ENLARGED DETAILS MAY 14TH, 2024

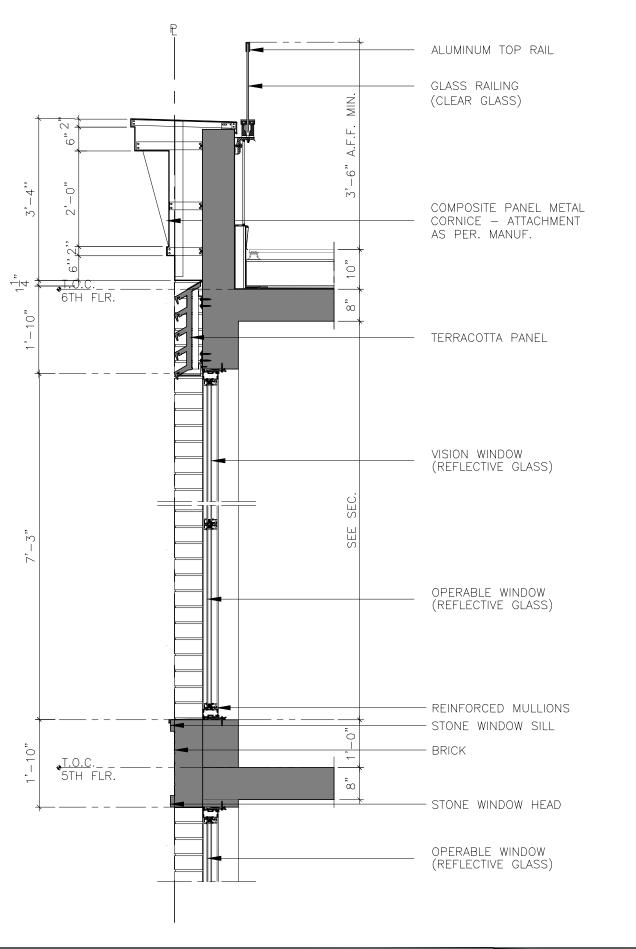
431 7TH AVENUE BROOKLYN, NY



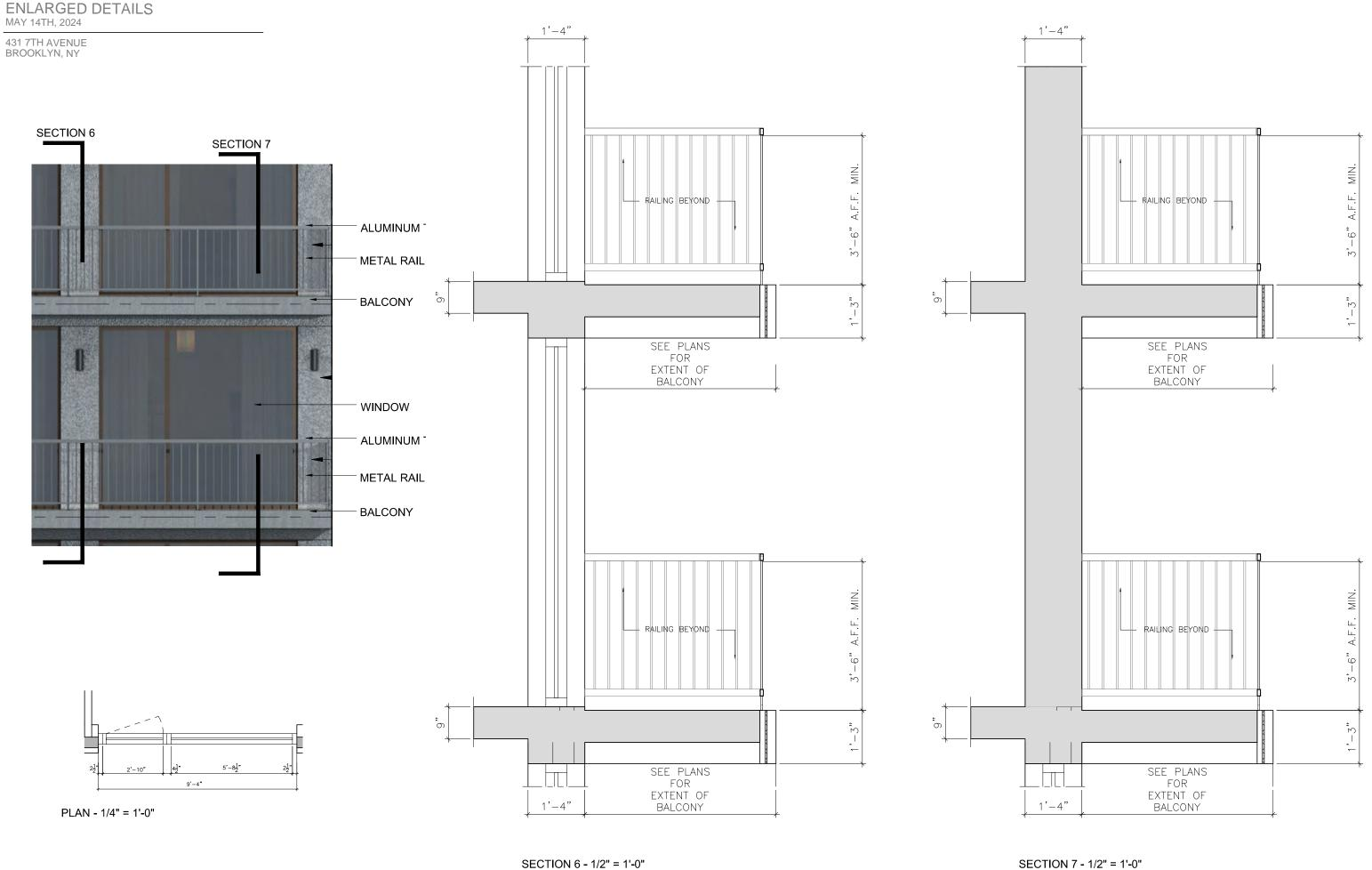
FACADE ELEVATION - 1/4" = 1'-0"



PLAN - 1/4" = 1'-0"



431 7TH AVE, BROOKLYN, NY 05/14/2024 I PAGE 31



SECTION 7 - 1/2" = 1'-0"



EXISTING TRAFFIC

2

24'-8"

2"

PROPOSED STREET TREE

X

TC 140.80

BC 140.39

TC 140.29

BC 139.81

Ç

M.C.

(A)

24

EL 141.24

MAIN ENTRANCE

75'-0" TO CORNER

EL 140.85

(B)

ADJACENET 4

STORY BUILDING

15'-0"

ROOF OVER

5TH FLOOR

15'-0"

190.92 \bullet

ADJACENET 4

SITE & ROOF PLAN SCALE = 1/8" = 1'-0"

STORY BUILDING

SIGN

7TH AVENUE (80' WIDE)

_SEISMIC GAP PER

EXISTING METAL

EXISTING TRAFFIC

BC 1613.7

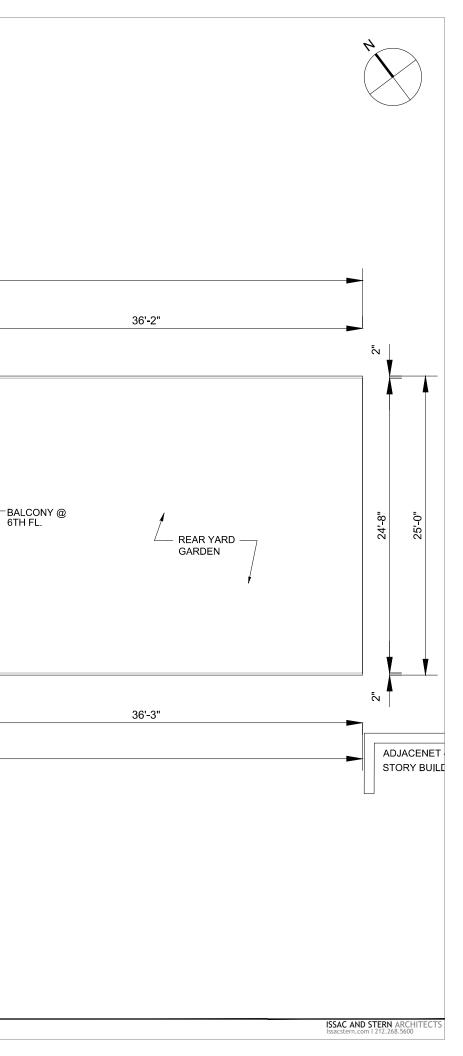
COVER

SIGN

25'-0"

431 7TH AVENUE BROOKLYN, NY

431 7TH AVE, BROOKLYN, NY 05/14/2024 | PAGE 33



97'-11"

21'-11"

ROOF OVER

6TH FLOOR

200.92

25'-8"

97'-11"

24'-8"

61'-8"

ROOF OVER STAIR BULKHEAD

209.92

10'-7"

61'-8"

14'-3"

10'-5"

10'-4"

ROOF OVER

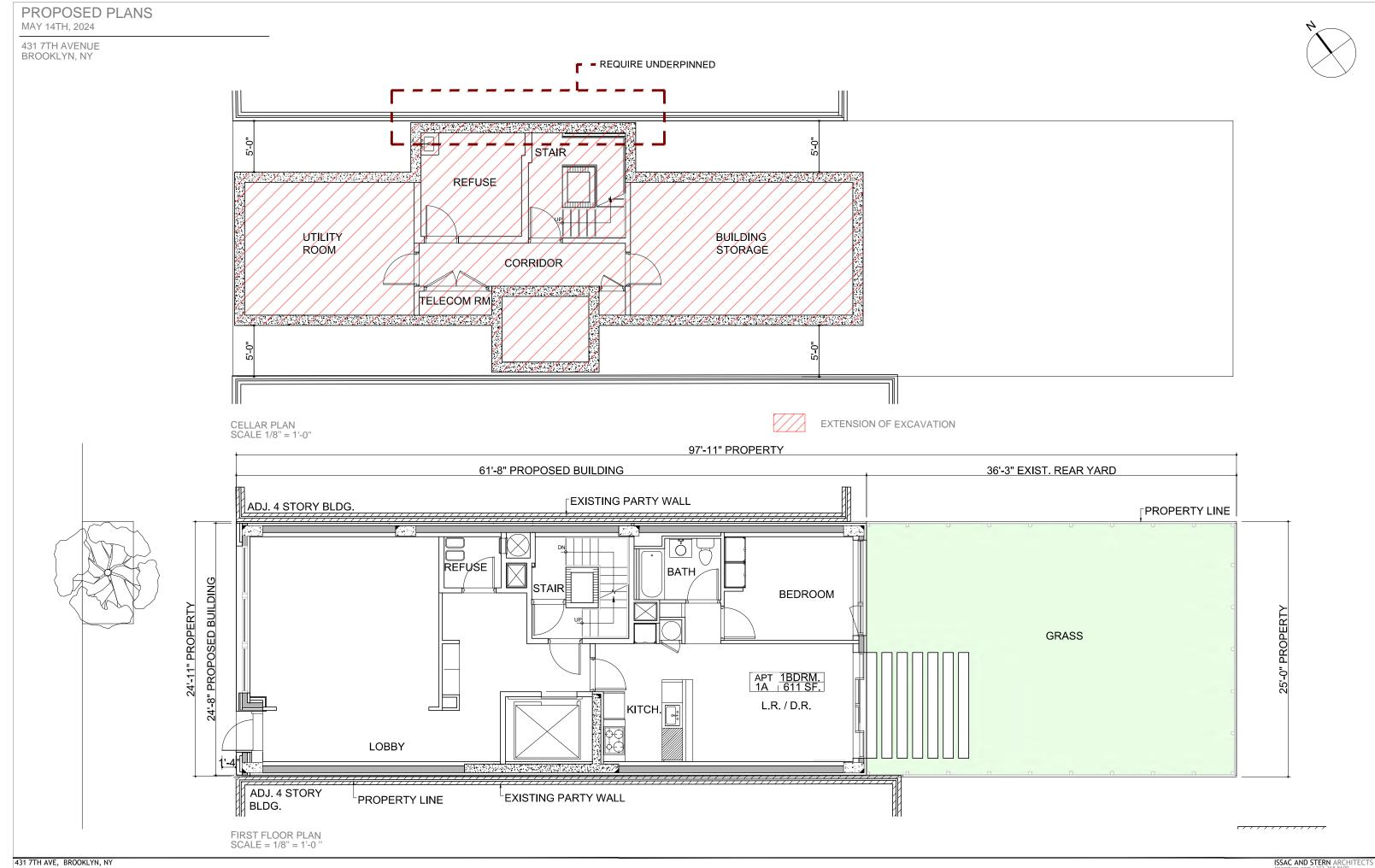
6TH FLOOR

10'-4"

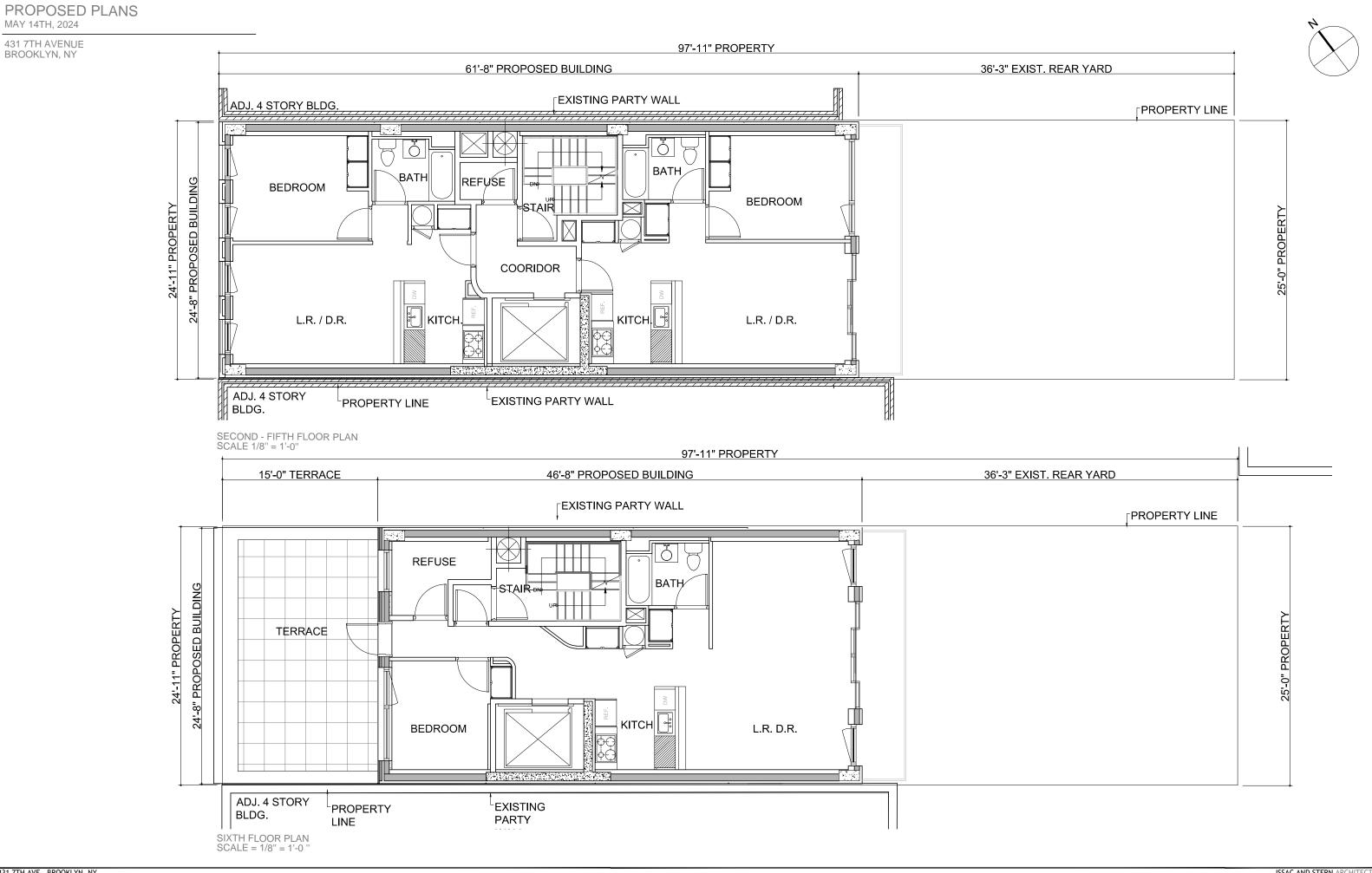
200.92

24'-8"

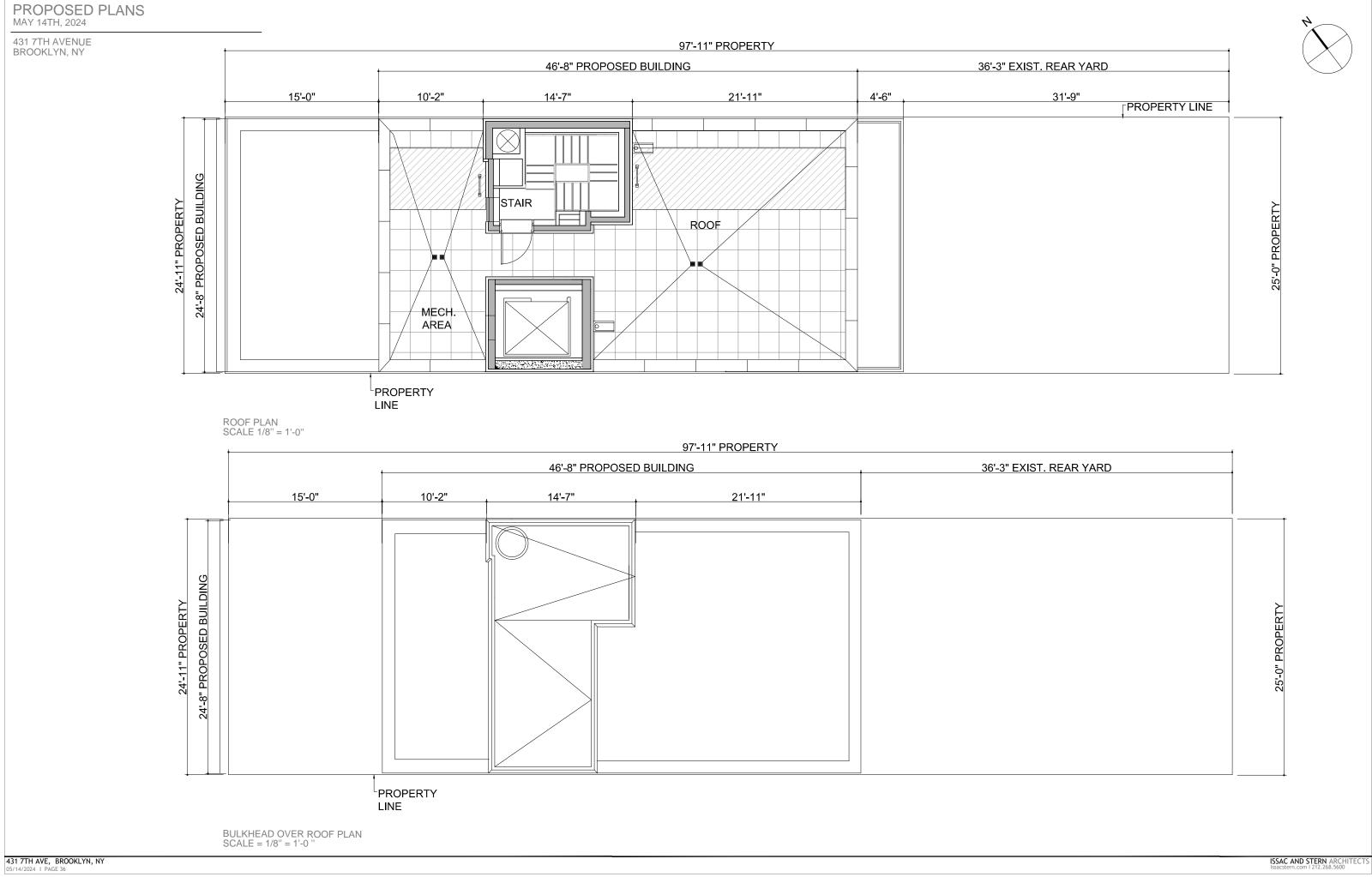
24'-9"







431 7TH AVE, BROOKLYN, NY 05/14/2024 I PAGE 35



STREET VIEW RENDERINGS MAY 14TH, 2024

431 7TH AVENUE BROOKLYN, NY





THANK YOU

ISSAC AND STERN ARCHITECTS



May 14, 2024 Public Hearing

The current proposal is: <u>Preservation Department – Item 3, LPC-23-10177</u>

431 7th Avenue – Park Slope Historic District Extension Borough of Brooklyn

To testify virtually, please join Zoom

Webinar ID: 825 9802 2468 Passcode: 721460 By Phone: 1 646-558-8656 US (New York) 877-853-5257 (Toll free) US 888 475 4499 (Toll free) **Note**: If you want to testify virtually on an item, join the Zoom webinar at the agenda's "Be Here by" time (about an hour in advance). When the Chair indicates it's time to testify, "raise your hand" via the Zoom app if you want to speak (*9 on the phone). Those who signed up in advance will be called first.

APPENDIX

ISSAC AND STERN ARCHITECTS Issacstern.com I 212.268.5600

431 7TH AVENUE BROOKLYN, NY








SITE VIEW VIEW B



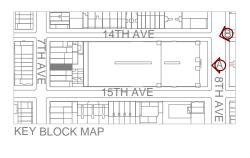
431 7TH AVENUE BROOKLYN, NY







SITE VIEW VIEW B



431 7TH AVENUE BROOKLYN, NY





H In the second ALC: NO FEE -7777 183 41 No.

SITE VIEW VIEW B





BULKHEAD EXAMPLES MAY 14TH, 2024

431 7TH AVENUE BROOKLYN, NY


Slope Parking Corporation

Wendy K. Josephs, OD

438 12TH STREET BLOCK: 1098 TAX LOT: 7509 ARIEL VIEW

VIEW A







431 7TH AVENUE BROOKLYN, NY



1014 8TH AVENUE BLOCK: 1094 TAX LOT: 7501 VIEW A

VIEW B


VIEW C





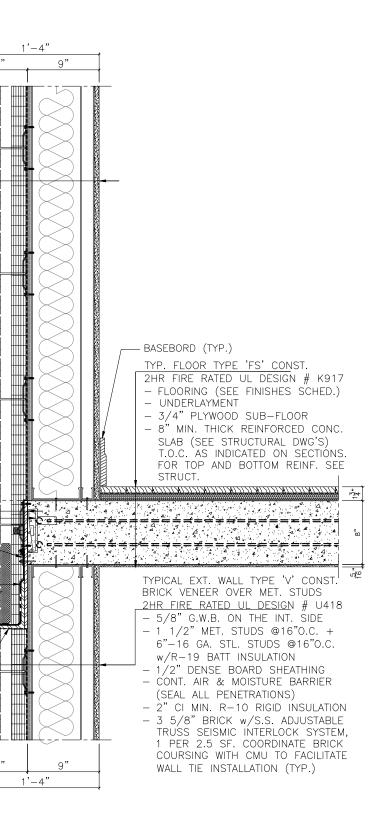
1014 8TH AVENUE





SCALE: 1" = 1'- 0"

WALL SECTION DETAIL @ FRONT ELEVATION SCALE: 1" = 1'- 0"





May 14, 2024 Public Hearing

The current proposal is: <u>Preservation Department – Item 3, LPC-23-10177</u>

431 7th Avenue – Park Slope Historic District Extension Borough of Brooklyn

To testify virtually, please join Zoom

Webinar ID: 825 9802 2468 Passcode: 721460 By Phone: 1 646-558-8656 US (New York) 877-853-5257 (Toll free) US 888 475 4499 (Toll free) **Note**: If you want to testify virtually on an item, join the Zoom webinar at the agenda's "Be Here by" time (about an hour in advance). When the Chair indicates it's time to testify, "raise your hand" via the Zoom app if you want to speak (*9 on the phone). Those who signed up in advance will be called first.