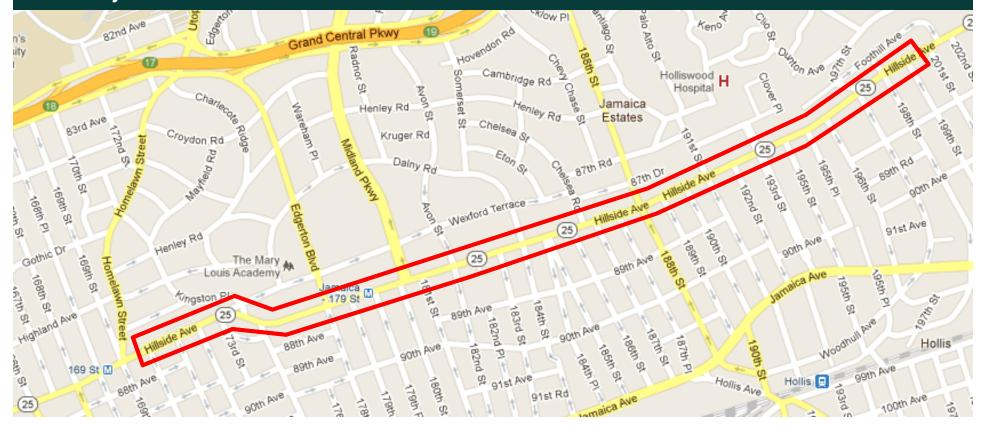


Commissioner Janette Sadik-Khan - New York City Department of Transportation
Office Research, Implementation and Safety, Presentation to Community Board 12 – Feb. 14, 2012

#### Context

- Hillside Avenue: 4 moving lanes, Left Turn Bays, Bus Lanes, and rush hour parking lanes
- Mixed use area: commercial and residential
- Heavy Pedestrian Traffic
- Major Bus Corridors: Q17, Q43, Q2, Q3, Q77, Q1



## Need: Why Hillside Avenue?

- High crash corridor
- Jamaica Hills Senior Safety Area
- Need for pedestrian safety improvements

#### Ranks in 95th Percentile for Queens Corridors

#### Hillside Ave - 172 St to 199 St, QN

Injury Summary, 2006-2010

	Total Injuries	Avg Inj/Yr	Avg Inj/Mile/Yr	Severity Percentile of Boro Corridors
Pedestrian	92	18.4	12.1	95%
Bicyclist	7	1.4	0.9	N/A
Motor Vehicle Occupant	322	64.4	42.4	95%
Total	421	84.2	55.5	95%

Fatalities, 01/01/2006-12/12/2011 : 4

Source: Injuries: NYS Dept. of Transportation Fatalities: NYC Dept. of Transpotation

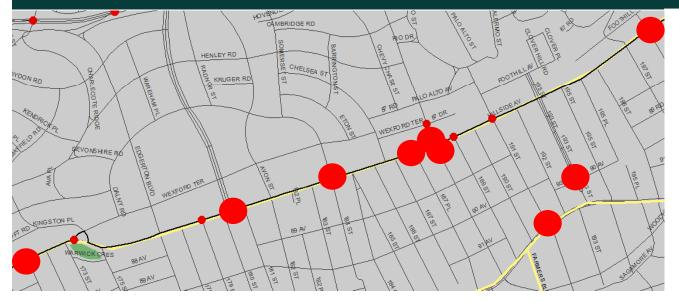
Pedestrian:	2
Bicyclist:	0
Motor Vehicle Occupant:	2

Route Length:

1.5

## Need: Why Hillside Avenue?

- Wide streets make pedestrian crossings of Hillside Avenue difficult
- Of 42 pedestrian crashes at signalized intersections 32 (76%) were crossing with the signal
- High Level of pedestrian fatalities: pedestrian was killed crossing Hillside Ave at 198<sup>th</sup> in 2011

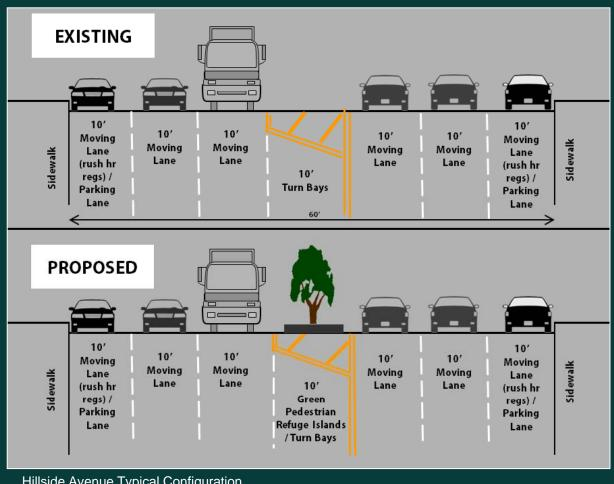


Fatalities (2002-2011)

- Pedestrian
- Motor Vehicle

# Proposal: Hillside Ave: 172<sup>nd</sup> St - 199<sup>th</sup> St

- Construct 5 green pedestrian safety islands
- Signalization to be added at 199<sup>th</sup> St



Hillside Avenue Typical Configuration

# Proposal: Green Pedestrian Island




Hillside Avenue at 197th Looking East

# Proposal: Green Pedestrian Island



Hillside Avenue at 197th Looking East

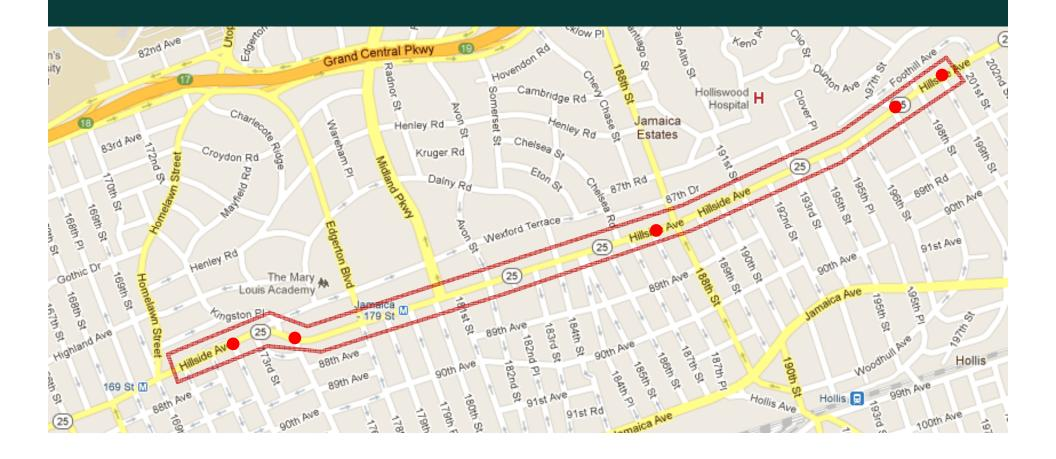
# Example: Green Pedestrian Island



Empire Blvd & Nostrand Ave Looking West - Brooklyn

### **Proposal Summary**

- Green pedestrian safety island locations
  - •172<sup>nd</sup> St (E)
  - •175<sup>th</sup> St (W)
  - •187th St (E)
  - •197<sup>th</sup> St (E)
  - •199<sup>th</sup> St (E)



#### Benefits of Proposal

- Creates safer crossing at key pedestrian intersections
- Pedestrian safety islands have been shown to reduce\*
  - Pedestrian crashes by 46%
  - Vehicle Crashes by 39%
- Improves pedestrian visibility and safety
- No removal of lanes or traffic capacity impact

Questions?



Contact: NYCDOT Queens Borough Commissioner's Office – qbc@dot.nyc.gov / (212) 839-2510