

MOSHOLU PARKWAY & PAUL AV

Presentation to Community Board 7 Transportation Committee

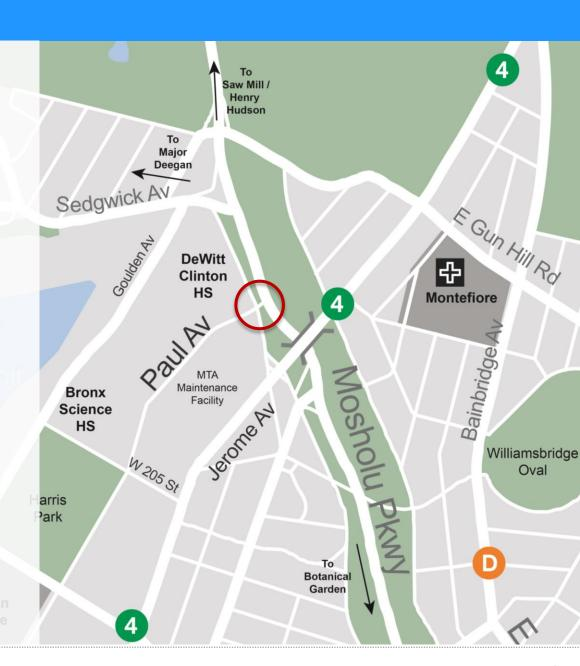
March 1, 2018





PROJECT AREA

- Heavy pedestrian traffic generated by schools in area (DeWitt Clinton High School, Bronx Science)
- 4 train station at Mosholu
 Pkwy and Jerome Av
- Bx1/2, Bx10, Bx28 buses
- MTA Jerome Yard and Maintenance Shop
- High density residential nearby, including Tracey Towers
- Connections to major institutions such as Botanical Garden and Montefiore
- Access to Major Deegan (I-87) and Saw Mill Parkway



nyc.gov/dot

SAFETY DATA

- 16 total injuries from traffic crashes at Mosholu Parkway and Paul Ave intersection
- 2 pedestrian injuries
 - 1 fatality December 26, 2011
 - Josbel Rivera, age 23, was killed in a hit and run. He was left lying in the street for two hours before someone noticed and called 911.

Mosholu Pkwy (Jerome Av to Sedgwick Av), Bronx Injury Summary, 2010-2014 (5 years)

	Total Injuries	Fatalities
Pedestrian	2	1
Bicyclists	0	0
Motor Vehicle Occupant	14	0
Total	16	0





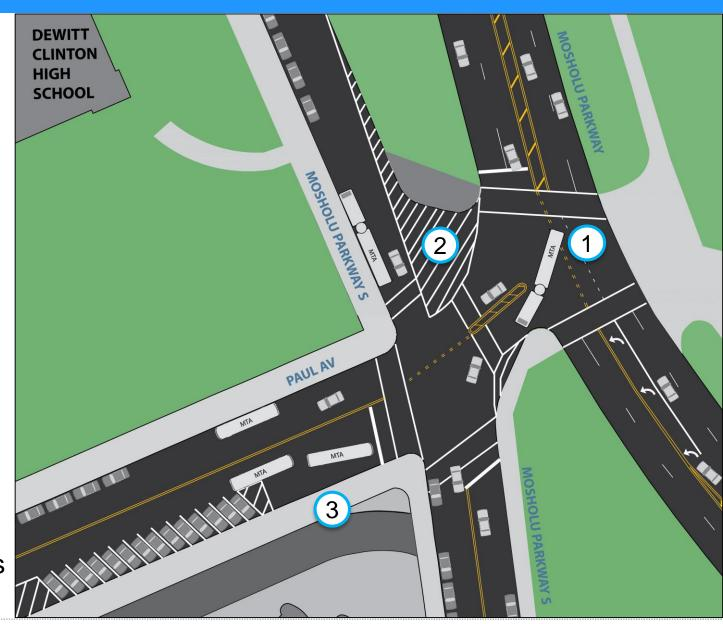
nyc.gov/dot 3

EXISTING CONDITIONS – MOSHOLU PKWY & PAUL AV

Head on conflicts with pedestrians from turning vehicles

2 Unprotected pedestrian space

3 Substandard bus operations



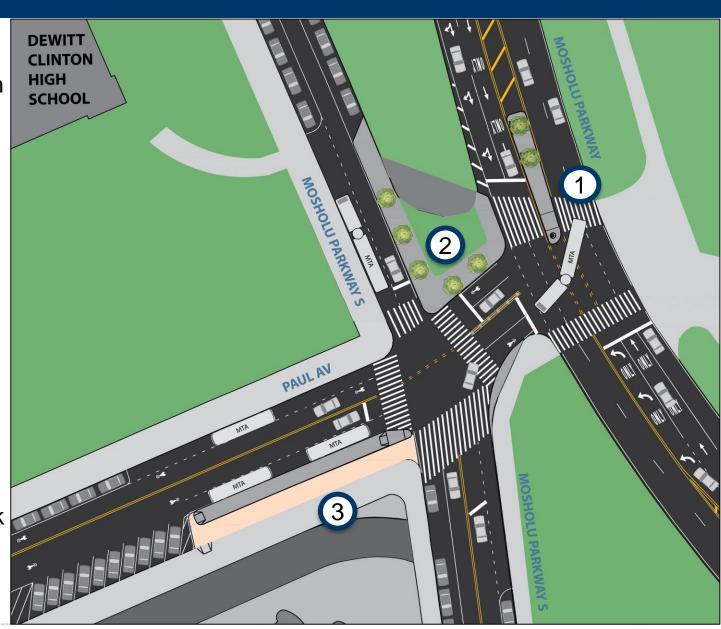
MOSHOLU PKWY & PAUL AV PROPOSAL – FUTURE BUILD

Add pedestrian island to shorten crossing distances and calm turns

Add concrete sidewalk

extension with landscaping (under investigation)

Add concrete
bus boarding
island with
painted sidewalk
extension to
improve bus
operations




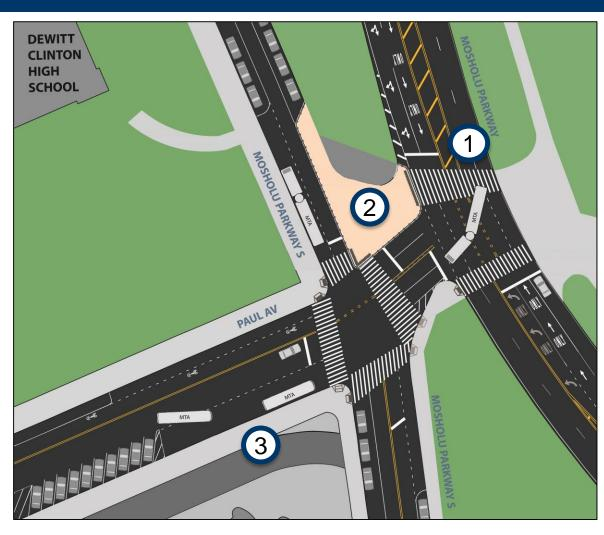
MOSHOLU PKWY & PAUL AV PROPOSAL – INTERIM (2018)

Install left turn traffic calming treatment



2 Install painted pedestrian space with flexible delineators






3 Install parking changes to ease bus movements.

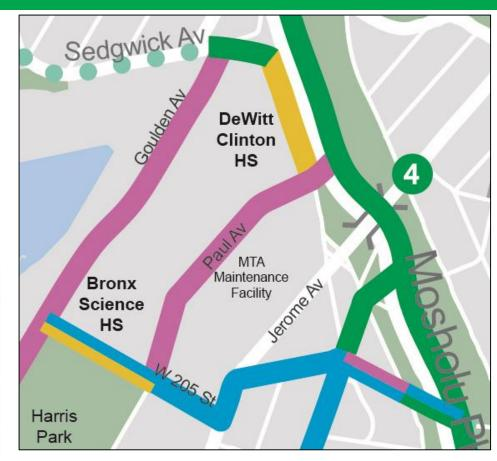
PROPOSED BICYCLE NETWORK UPGRADES


Upgrade signed route to shared lanes on Paul Av between W 205 St and Mosholu Parkway

- Provides wayfinding and indicates safe place on street to bike
- Alerts drivers to presence of people riding bikes
- No impact on parking or moving lanes









Protected Bicycle



Convential Bicycle Lane



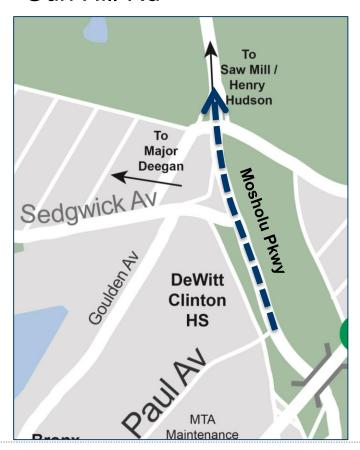
Shared Lane

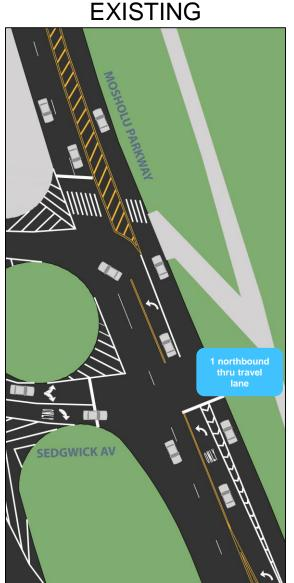



Signed Route

MOSHOLU PKWY & SEDGWICK AV PROPOSAL

Re-align lanes to maintain 2 northbound travel lanes between Paul Avenue and Gun Hill Rd







nyc.gov/dot



THANK YOU

Questions?













NYC DOT

OT NYC DOT

nyc_dot

NYC DOT