


Agenda

- DOT Public Realm Overview
- 2024 Programming Highlights
- Community Survey Feedback
- 2025 Vision & Next Steps



NYC DOT Public Realm















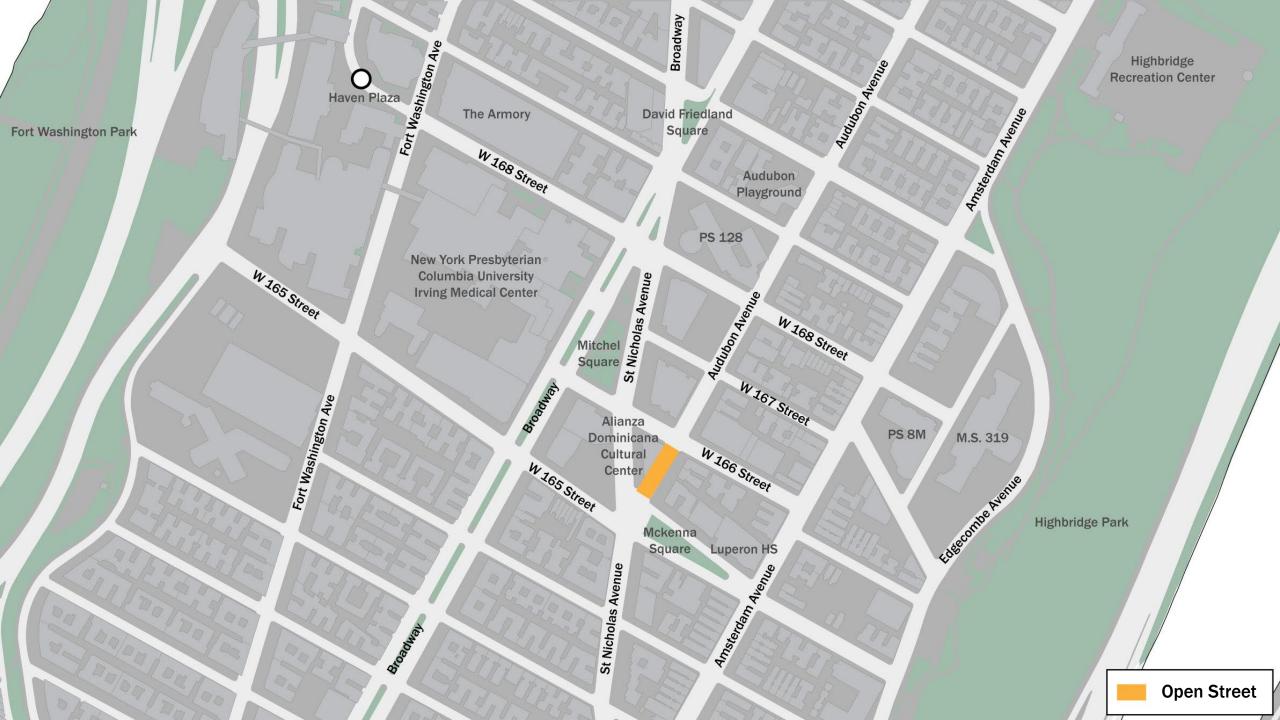














Project Background

- Audubon Avenue is a NYC DOT Streets
 Plan Priority Investment Area
- Piloted Open Street: Full Closure since summer 2024 24/7 schedule
- Daily maintenance and operations services by the Hort (DOT contractor)
 - Setting up/breaking down tables, chairs, and umbrellas daily
 - 2x daily sweeping + cleaning, and pressure washing monthly
 - Horticulture care seasonally
 - Ongoing programming



















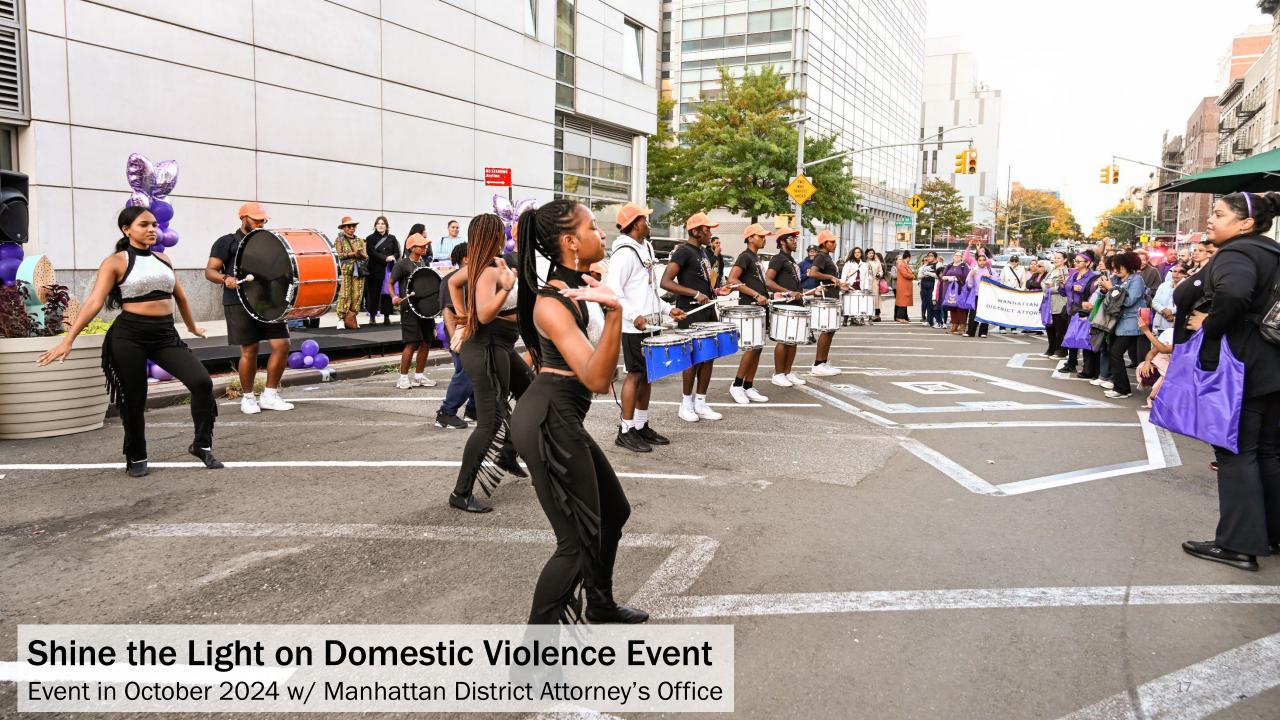














Asphalt Art – Community Engagement

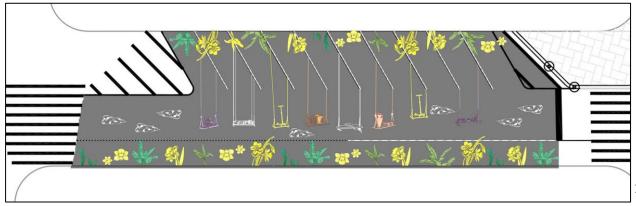
- Street Lab and artist Mildor Chevalier gathered input and ideas for an asphalt art mural during 3 events in fall 2024
- Street Lab used their IMAGINE programming series to create an engagement station with writing, drawing, and photo taking activities, and customized prompts to gather ideas for a future mural on Audubon Ave
- Community ideas and feedback were adapted by the artist into a unique, playful, light-touch design implemented as asphalt art mural

















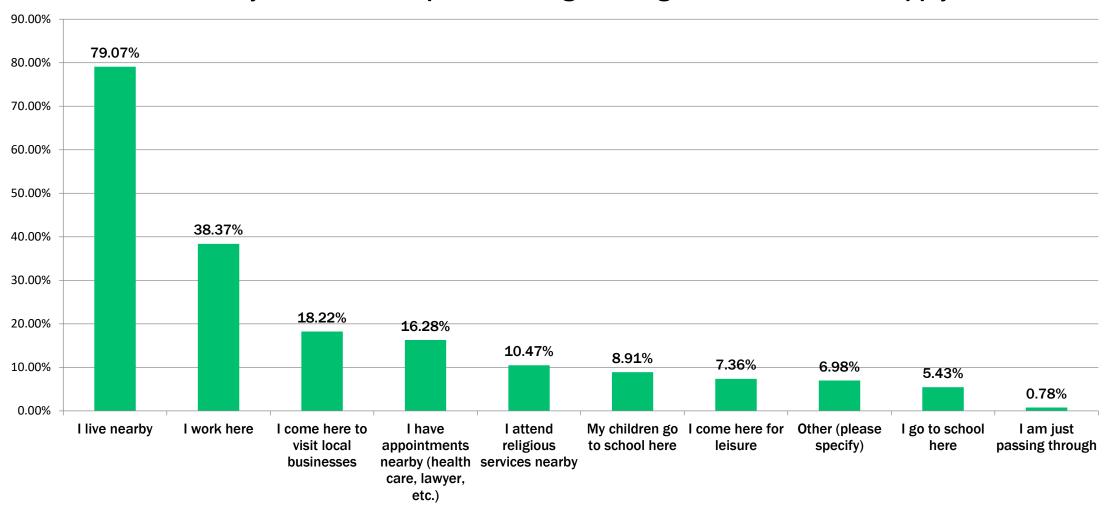
November 2024 w/ Street Lab, Artist Mildor Chevalier, and Washington Heights Community



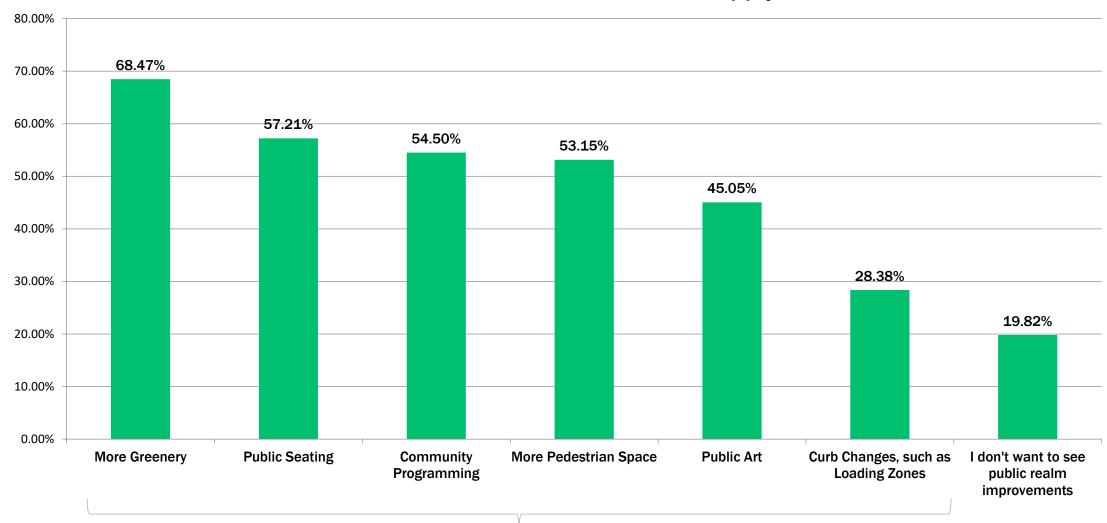
- Throughout the summer and fall 2024, NYC DOT facilitated a feedback survey for the community to share comments and ideas for the Audubon Open Street
- The survey was promoted via signage, email outreach, newsletters, and so on.
- The survey was available in both English and Spanish
- 259 individuals responded to the survey between June 2024 and January 2025



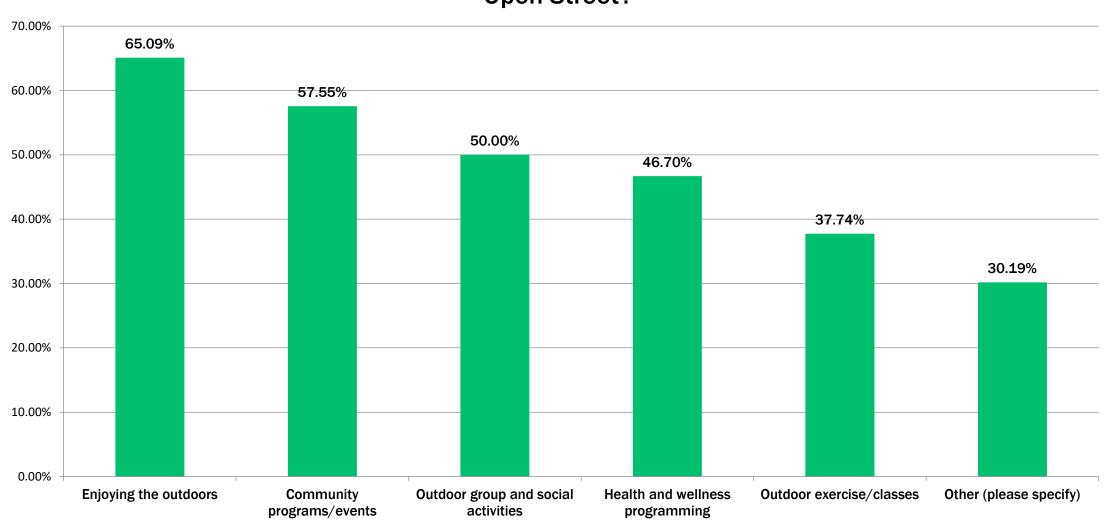
What is your relationship to Washington Heights? Select all that apply.



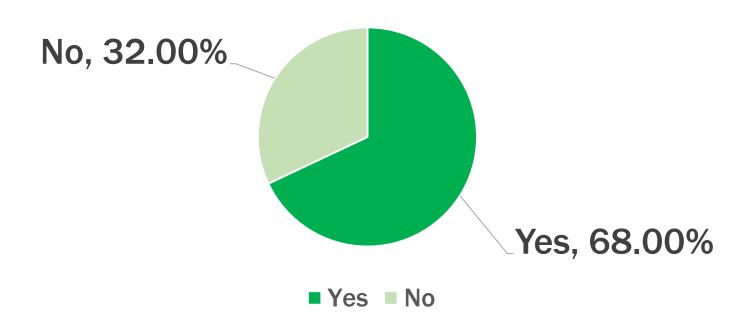
What are some public realm improvements you would like to see on Audubon Avenue? Select all that apply.



What types of activities and uses would you want on the Audubon Avenue Open Street?



Do you want to see the proposed Open Street on Audubon Avenue?



Positive Feedback:

- Community Space: Many respondents appreciate the idea of creating an open space for community use
- **Pedestrian Safety:** Some feedback highlighted the improvement in pedestrian safety, particularly for children, elderly, and residents who walk in the area.
- **Support for Local Businesses**: A few responses suggested that creating pedestrian spaces boosts business activity nearby

Concerns and Other Feedback:

- Parking Issues: Some responses focused on the loss of parking spaces because of the Open Street
- Disruption to Local Traffic: A few responses mentioned the disruption caused by diverting traffic and how it affects those who rely on vehicles to navigate the area
- Quality of Life Issues: Some respondents noted certain quality of life impacts as a result of the Open Street

Outreach and Next Steps

- Following the success of the Open Street and positive response from the community,
 DOT is proposing to implement a Street Improvement Project to formally redesign the block as a pedestrian plaza
- DOT to host a series of community workshops in spring 2025 to gather feedback, comments, and ideas ahead of any redesign
- DOT to conduct traffic analysis and make recommendations on loading zones, signal changes, and evaluate traffic network impacts
- Following the workshops, DOT will return to CB 12 to present a final design proposal for feedback, comments, and ideas
- The Street Improvement Project would then be implemented in summer 2025 using DOT's public realm tool-kit






MTA M2 Bus Re-Route Since Summer 2024




Deliveries, loading, and drop offs/pick ups











Upcoming Event – February 8th 2pm





Thank You!

Questions? Email openstreets@dot.nyc.gov









